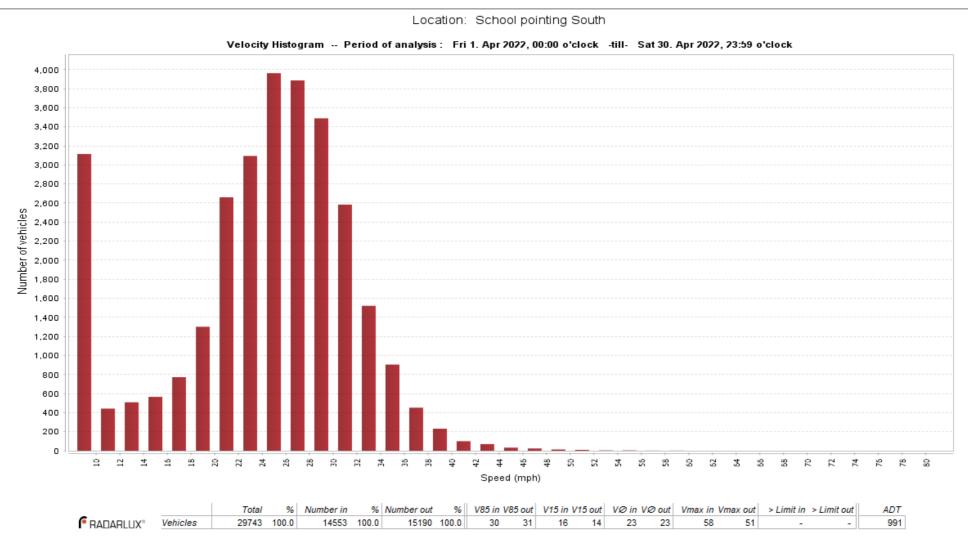
## **Speed Indication Device**

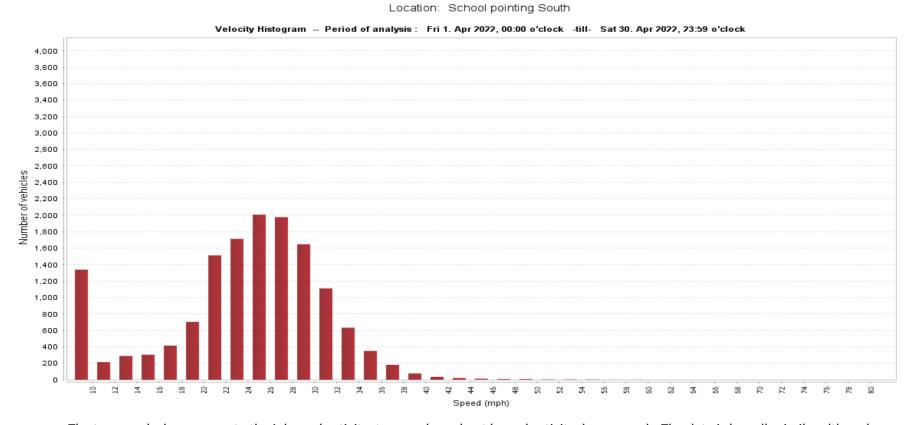
Mill Road adjacent to school (approximately 40m from the school exit), traffic heading North towards Church.

Period 01/04/2022 - 30/04/2022



The report for April consists of three graphs. The SID was configured to record vehicles passing in both directions, heading towards the school (in) and heading away from the school (out), to see whether there was an appreciable difference in vehicle volumes and driver behaviour. Whilst the unit would capture vehicles heading out of Occold, drivers would not have been aware of the fact and no reading would have been visible. The graph above is a composite of travel in both directions. A total of 29743

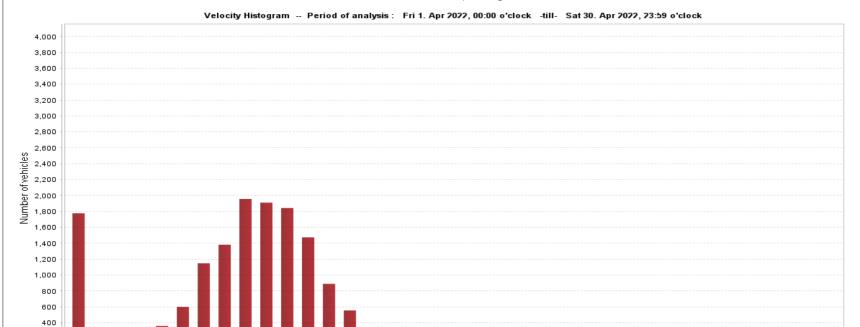
movements were captured, split 14553 heading in and 15190 heading out. The highest speed recorded was 58mph heading in (between 04:15 & 04:19 on the 1<sup>st</sup>) and 51mph heading out (between 00:50 & 00:54 on the 1<sup>st</sup>). The activity for both directions was broadly the same but it is interesting to note that over 600 more vehicles travelled out of the village away from the school than towards the school. Eighty five percent of the vehicles passing the SID did so at 30 mph (in) and 31 mph (out), the average speed was 23mph.



The two graphs here separate the inbound activity, top graph, and out bound activity, lower graph. The data is broadly similar although there is a distinct indication that more vehicles leaving the village passed the SID at a higher speed.

speed	in	out
24-26	2007	1956
26-28	1977	1910
28-30	1646	1843
30-32	1110	1474
32-34	632	889
34-36	350	554
36-38	180	271

Location: School pointing South



Speed (mph)

200